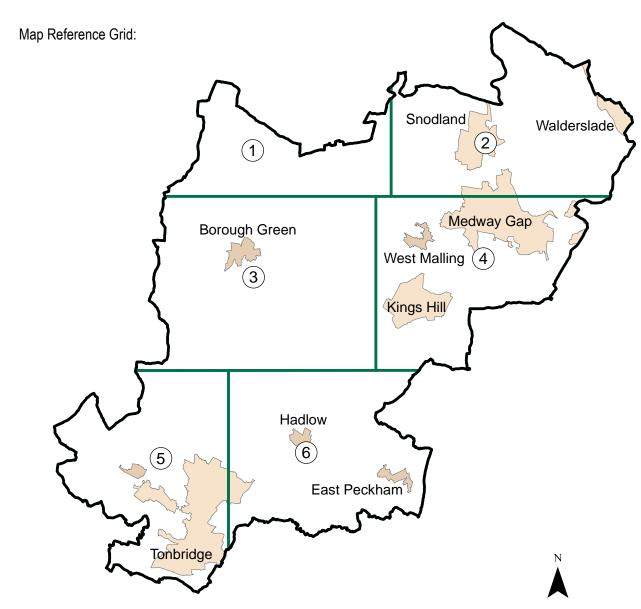
Tonbridge and Malling Borough Local Development Framework

Proposals Map

May 2012



Sheets 1-6 Map Scale 1:12,500



LEGEND



Core Strategy

CP3 Green Belt



CP5 Strategic Gap



CP7 Areas of Outstanding Natural Beauty



CP8 Sites of Special Scientific Interest



CP10 Flood Protection (Flood Zone 2)



CP11 Urban Areas



CP12 Rural Sevice Centres



CP13 Other Rural Settlements



CP16 Bushey Wood Area of Opportunity

Development Land Allocations



H1 Firm Housing Allocations



Master Plan Areas



H4 Constrained Housing Sites



E1 Safeguarded Employment Land



E2 Other Employment Land including other Employment Sites which are Major Development Sites in the Green Belt (Policy M1 (Part))



E3 Employment Allocations



R1 Retail Centres

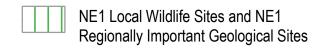


S1 Safeguarding for Public Utilities & Infrastructure

S2 West Malling Station

S3 Travelling Showpeople Site

Managing Development and the Environment





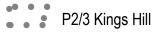


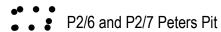






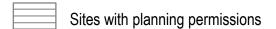
Saved Policies





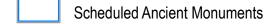
For information purposes only

Tonbridge Town Centre - See inset map in Tonbridge Central Area Action Plan



 Road Schemes with Planning Permission as at 31st March 2006





scheduled Ancient Monuments (small)



——— Channel Tunnel Rail Link